

# Science for Georgia

Amy Sharma, PhD
Executive Director

Amy.Sharma@sci4ga.org



#### An Introduction to





#### www.scienceforgeorgia.org © Science for Georgia, Inc 2022

#### About Science for Georgia



66 To build a grass roots network of science-friendly people who believe science and technology can solve the world's biggest problems.



To improve communication among scientists and the public









#### About Science for Georgia

Increase public engagement with science





#### About Science for Georgia

Advocate for the responsible use of science in public policy







#### OPEN LETTER FROM THE SCIENCE COMMUNITY: PROPOSED MINING NEAR OKEFENOKEE SWAMP

The science and engineering community has composed and signed this letter about the most-likely effects of a mine near the Okefenokee Swamp.

Open letter to the Georgia Community:

Activate

Communicate

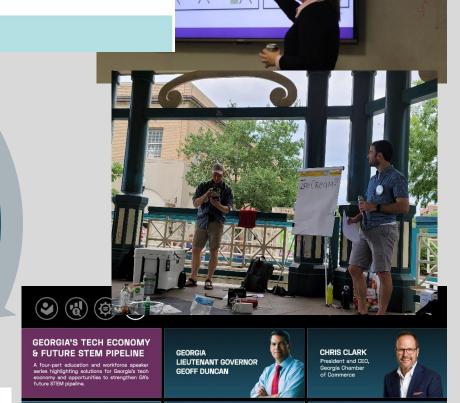


Collaborate

MAY 26, 2022

**HOSTED BY DOGWOOD ALLIANCE & SCIENCE FOR GEORGIA** 

CONFERENCE





REBECCA PARSHALL, PhD



LAWRENCE BAINES, PhD







STEPHEN PRUITT











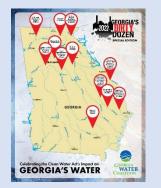




# Environmental Justice Mapping Tool



- Founded in 2002 to fight the privatization of Georgia's water
  - Over 250 member groups from around the state
    - Leadership Team guided by 13 member groups
      - 26 member Legislative Team works collaboratively to introduce proactive equitable water policy & stop rollbacks to current protective water policy
        - Provides non-partisan, science-based information about the importance
           even critical nature of prudent statewide water management.



www.gawater.org

www.protectgeorgia.org









## EJ Map Project

- GA has Superfund sites.
- GA-DNR Environmental Protection Division distributes
   Hazardous Waste Trust fund monies for remediation.
- DNR Process does not account for EJ Concerns!
- GOAL
  - Map Sites vs. Social Economic Indicators
  - Empower partners and communities to advocate for clean up money.

#### Let's take a look

Follow along online...



https://bit.ly/EJ-Map-v1



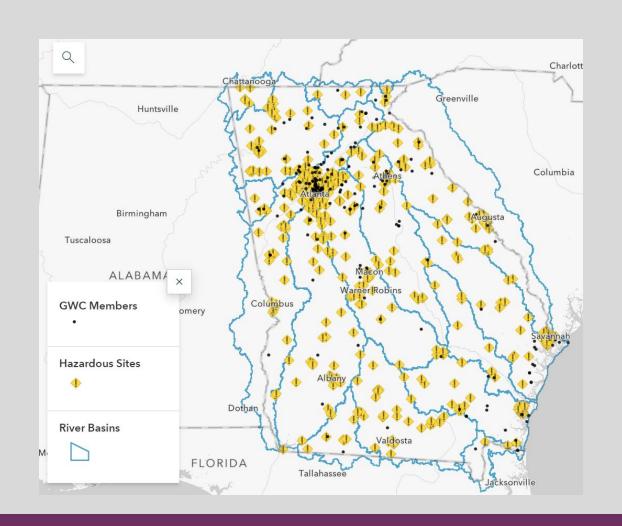
#### **Environmental Indicators**

HSI Sites – Classified I-V

Georgia Water Coalition

Members

Georgia river basins





### Demographic Indicators

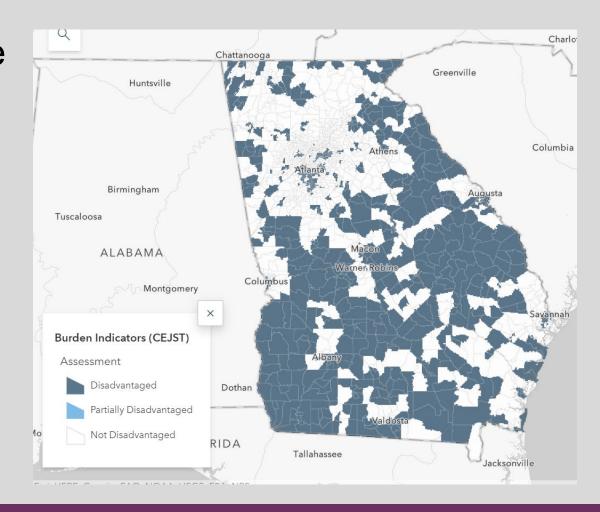
- Demographic indicators based on EPA's EJScreen tool
  - 7 different factors to evaluate environmental justice burden
- Displayed as percentiles





#### **Burden Indicators**

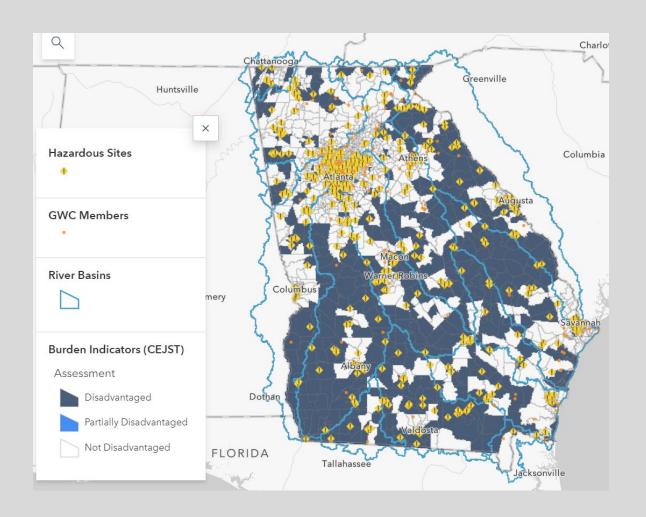
- Climate and Economic Justice Screening Tool (CEJST)
  - Identifies
     disadvantaged vs advantaged
     using many different indicators
- A more cumulative measure of environmental justice burden





## **Current Map**

- EJScreen and CEJST are visible at different zoom extents
- CEJST pop-ups
  - Pop-ups are under construction





## Get Involved in the Map

- Let us know what you think should be in the map and EJ Index.
- Is your community near a site? Would you like to work together to advocate for change?
- Any ideas to sustain a Data Project and to grow community outreach?



https://bit.ly/EJ-Map-v1

# Collaboration is the Heart of Science









Bit.ly/Sci4Ga-Vol

#### Join Our

- Newsletter
- Partner Network
- Uni/College Network

#### **Get**

- SciComm and Advocacy
  Training
  - Fun things to do



### By The End of Summer



Bit.ly/Sci4Ga-Vol

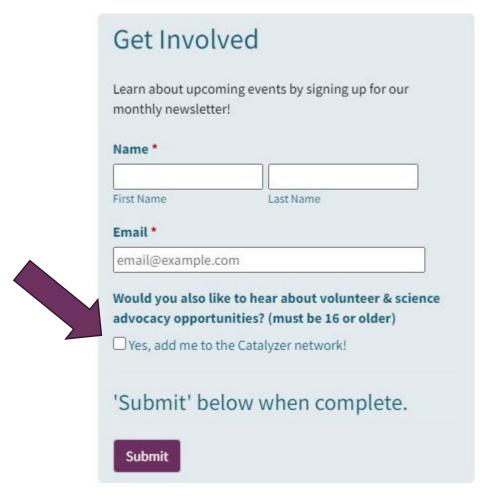
- Planned Follow-Up Roundtable
   / Speaker Series / Events
- Scheduled 10 free SciComm Academy Workshops
- Advocacy Toolkit
- Uni/College Network



# Find an Orange Shirt OR



Bit.ly/Sci4Ga-Vol





# Find an Orange Shirt OR





Bit.ly/Sci4Ga-Vol

